

Conjunctive use and management of groundwater and surface water



Groundwater Governance A Global Framework for Action











2

Groundwater Governance - A Global Framework for Action

Groundwater Governance - A Global Framework for Action (2011-2014) is a joint project supported by the Global Environment Facility (GEF) and implemented by the Food and Agriculture Organisation of the United Nations (FAO), jointly with UNESCO's International Hydrological Programme (UNESCO-IHP), the International Association of Hydrologists (IAH) and the World Bank.

The project is designed to raise awareness of the importance of groundwater resources for many regions of the world, and identify and promote best practices in groundwater governance as a way to achieve the sustainable management of groundwater resources.

The first phase of the project consists of a review of the global situation of groundwater governance and aims to develop of a Global Groundwater Diagnostic that integrates regional and country experiences with prospects for the future. This first phase builds on a series of case studies, thematic papers and five regional consultations.

Twelve thematic papers have thus been prepared to synthesize the current knowledge and experience concerning key economic, policy, institutional, environmental and technical aspects of groundwater management, and address emerging issues and innovative approaches. The 12 thematic papers are listed below and are available on the project website along with a Synthesis Report on Groundwater Governance that compiles the results of the case studies and the thematic papers.

The second phase of the project will develop the main project outcome, a Global Framework for Action consisting of a set of policy and institutional guidelines, recommendations and best practices designed to improve groundwater management at country/local level, and groundwater governance at local, national and transboundary levels.

Thematic Papers

- No.1 Trends in groundwater pollution; trends in loss of groundwater quality and related aquifers services
- No.2 Conjunctive use and management of groundwater and surface water
- No.3 Urban-rural tensions; opportunities for co-management
- No.4 Management of recharge / discharge processes and aquifer equilibrium states
- No.5 Groundwater policy and governance
- No.6 Legal framework for sustainable groundwater governance
- No.7 Trends in local groundwater management institutions / user partnerships
- **No.8** Social adoption of groundwater pumping technology and the development of groundwater cultures: governance at the point of abstraction
- No.9 Macro-economic trends that influence demand for groundwater and related aquifer services
- No. 10 Governance of the subsurface and groundwater frontier
- No.11 Political economy of groundwater governance
- No.12 Groundwater and climate change adaptation

www.groundwatergovernance.org



GROUNDWATER GOVERNANCE: A Global Framework for Country Action GEF ID 3726

Thematic Paper 2: CONJUNCTIVE USE AND MANAGEMENT OF GROUNDWATER AND SURFACE WATER

By

W R Evans & R Evans (Messrs SKM Australia)

Conjunctive use and management of groundwater and surface water within existing irrigation commands: the need for a new focus on an old paradigm

WR Evans, RS Evans and GF Holland

Sinclair Knight Merz , Australia

Table of Contents

1.	Introduction3
Par	t 1 Baseline
2.	Concepts and misconceptions of conjunctive use
Par	t 2 Diagnostic
3.	Examples of successes and failures of conjunctive use19
4.	Scope for securing social and environmental benefits through conjunctive use schemes
5.	Governance tools that promote the adoption of conjunctive use
Part	3 Prospects
6.	Prospects for slowing or reversing trends through 'governance'
7.	Conclusions41
8.	References

1.	Summary of types of aquifer recharge enhancement strategies8
2.	Aquifer typology9
3.	Typical characteristics of groundwater and surface water15
4.	Summary of drivers for sole use of groundwater or surface water resources
5.	Varying ownership models and degree of management for groundwater and surface water based irrigation commands

List of Figures

1.	Schematic long-profile of a typical alluvial groundwater system in a humid region detailing variation in groundwater-surface water connectivity and salinisation hazards	
2.	Connectivity relationships: a) gaining connected system; b) losing connected system; c) disconnected system; d) fluctuating connected/disconnected system	
3.	Simplified groundwater pumping time and impact relationship	13
4.	Comparison of watertable depth before (1984) and after (1998) recharge, Uttar Pradesh. Maps of Lakhaoti Branch Canal, Utter Pradesh, India, showing post monsoon depth to groundwater before after recharge management began. Dark blue areas show where groundwater levels are close to surface	and the
5.	Hydrogeological profile along the flow direction of the Carrizal aquifer system	.23
6.	Water budget, Burdekin district, Australia	27
7.	Increasing trend in conjunctive use, Punjab, Pakistan	27

1. Introduction

Conjunctive use of groundwater and surface water in an irrigation setting is the process of using water from the two different sources for consumptive purposes. Conjunctive use can refer to the practice at the farm level of sourcing water from both a well and from an irrigation delivery canal, or can refer to a strategic approach at the irrigation command level where surface water and groundwater inputs are centrally managed as an input to irrigation systems. Accordingly, conjunctive use can be characterised as being planned (where it is practiced as a direct result of management intention – generally a top down approach) compared with spontaneous use (where it occurs at a grass roots level – generally a bottom up approach). The significant difference between unplanned and planned conjunctive use, and the approach governance must take to maximise the potential benefits from such use, is explored within this paper. Where both surface and groundwater sources are directly available to the end user, spontaneous conjunctive use usually proliferates, with individuals opportunistically able to make decisions about water sources at the farm scale.

The planned conjunctive use of groundwater and surface water has the potential to offer benefits in terms of economic and social outcomes through significantly increased water use efficiency. It supports greater food and fibre yield per unit of water use, an important consideration within the international policy arena given the critical concerns for food security that prevail in many parts of the world. At the resource level, groundwater pumping for irrigation used in conjunction with surface water provides benefits that increase the water supply or mitigate undesirable fluctuations in the supply (Tsur, 1990) and control shallow watertable levels and consequent soil salinity.

The absence of a strategic agenda within governments, and of planners, to capitalise on the potential for planned conjunctive use to support these needs, is generally a significant impediment to meeting national and international objectives as they pertain to food and fibre security. There is an urgent need to maximize production within the context of the sustainable management of groundwater and surface water. The challenges posed by this in some ways reflect the evolution in objectives and management approaches that have been, and remain, common to irrigation development throughout the world. Many existing irrigation commands source their water supply from both the capture of catchment runoff and aquifer systems. Typically, water has been sourced from either surface or groundwater supplies with the primary supply supplemented by the alternative source over time. Accordingly, governance settings, infrastructure provisions and water management arrangements have emphasised the requirements of the primary source of supply, inevitably requiring the "retrofitting" of management approaches onto existing irrigation commands to incorporate supplementary water sources over time. Optimising the management and use of such resources, which have been developed separately will in some situations require substantial investment in capital infrastructure and reform of institutional structures. Put simply, planned conjunctive use is relatively simple with greenfield (or new development sites), but significantly harder to achieve within existing hydro-physical and institutional/social systems.

Whilst these challenges and the associated benefits of a strategically planned approach are well understood and the subject of numerous reports written on the topic of conjunctive use management, the current status of water management and planning around the world suggests that little has been achieved in its widespread implementation. This paper explores the reasons underpinning the apparent poor approach to full integration in the management and use of both water sources, and the absence of more coordinated planning. It is the authors' view that there remain significant gaps in water managers' understanding as to what aspects of the contemporary management regime require overhaul to achieve integrated management and the improved outcomes that could be expected as compared with separate management arrangements . Such lack of understanding is an important impediment to the governance, institutional and physical infrastructure reforms whereby planned conjunctive use could improve existing management and regulatory arrangements. Reforms may also be impeded by different 'ownership' models of groundwater and surface water delivery infrastructure and the associated entitlement regime (i.e. private and /or public); a situation that has implications for social and institutional behaviour and ultimately the adoption of a conjunctive management approach.

This paper is intended to provide insight into these barriers to adoption and hence provide a new focus on an old paradigm; a focus intended to make progress with the objective of improved water management and water use efficiency and so support longer term outcomes in the form of improved food security in critical parts of the world.

Part 1: Baseline

2. Concepts and misconceptions of conjunctive use

In most climates around the world, precipitation, and consequently peak river discharge, occurs during a particular season of the year, whereas crop irrigation water requirements are at their greatest during periods of low rainfall when unregulated stream flows are significantly lower. For many irrigation systems, water supply is aligned with crop water requirements through the construction and management of dams which capture water during periods of high flow, enabling regulated releases to meet crop water requirements. However, the construction, operation and distribution of water from dams are inherently costly undertakings. Furthermore, dams and the associated distribution systems are commonly subject to high system losses through evaporation and leakage (though it is debateable whether the latter is actually detrimental given that it often contributes substantially to groundwater recharge), and they have social and ecological impacts upon communities and the environment in and on which they are built.

Conversely, under natural recharge regimes, groundwater storage requires no infrastructure, the aquifer serving as the natural distribution system. The point of irrigation, in a groundwater-fed irrigation command, is commonly opportunistically located close to the groundwater extraction point, which in turn is integrated into on-farm irrigation infrastructure. Under a sustainable extraction regime, groundwater of a suitable quality can provide a reliable source of water either as a sole supply of water, or to supplement alternative sources. Commonly, the large storage to annual use ratio typical of many regional aquifers means that the reliability of supply from groundwater is less affected by seasonal conditions than are surface water systems, and may indeed provide significant buffering against droughts. However, most intensively used groundwater systems (within the context of irrigation) are located in the semi-arid parts of the world and are characterised by relatively low annual recharge. Then the ratio of annual use to long term annual recharge becomes the predominant measure of sustainability for these systems, independent of aquifer storage. Whilst providing a large storage and natural distribution system, aquifers are, generally speaking, unable to capture a significant portion of runoff arising from large rainfall events. Aquifers therefore do not annually harvest water on a scale that justifies the construction and operation of centralised water delivery systems based on groundwater alone.

These specific characteristics of surface and groundwater resources have important implications for the optimal design and operation of irrigation systems. However the benefits and limitations are rarely fully considered in the optimisation of system design. Rather supply design is normally focused upon one source of water, with conjunctive use often an 'after thought' and hence infrastructure and management responses are retro-fitted to existing arrangements.

'Conjunctive use' as for many such technical terms, is the subject of a range of definitions. It is defined by Foster *et al.* (2010) as a situation where:

both groundwater and surface water are developed (or co-exist and can be developed) to supply a given ... irrigation canal-command – although not necessarily using both sources continuously over time nor providing each individual water user from both sources.

Alternatively FAO (1995) describe conjunctive use as 'use of surface water and groundwater consists of harmoniously combining the use of both sources of water in order to minimise the undesirable physical, environmental and economical effects of each solution and to optimise the water demand/supply balance'.

Considering both of these definitions, the aim of conjunctive use and management is to maximise the benefits arising from the innate characteristics of surface and groundwater water use; characteristics that through planned integration of both water sources, provide complementary and optimal productivity and water use efficiency outcomes.

At the farm scale, conjunctive use is implemented on a day to day basis with 'management' characterised by low level (or micro) decisions incorporating factors such as resource availability, costs of delivery to the crop, tradability of unused allocation and water quality. Collectively, these factors contribute to minimising costs, optimising production and maximising net profitability. However, at the irrigation command level, planned conjunctive water use and management aims for higher level objectives. Planned conjunctive use is expected to optimise productivity and equity in the management of surface water and groundwater resources (World Bank 2006) and promote economic, environmental and social sustainability.

Depending on the relative volumetric mix of the two resources, and the manner in which associated irrigation has been historically developed, the nature of conjunctive use at any one irrigation command will be significantly different. For example, management approaches must be different where ninety percent of the available water is from one of the two resources as compared to the situation where neither resource supplies a majority. Also subtly, groundwater can have three separate roles within a conjunctive management framework; it can be used as an alternative method to distribute water across irrigation commands; it can be used as a storage mechanism to smooth out the supply/demand balance either across seasonal patterns of water availability, or across decadal variability in climate; or it can be used to manage shallow water tables to reduce salinisation and waterlogging. Management (and governance) approaches must be aware of these subtleties in attributes and plan accordingly.

Within this context, Suhaquillo (2004) discusses the use of aquifer storage and the partitioning of its use into artificial recharge versus the alternate use of groundwater and surface water depending on seasonally available water.

Related to Suhaquillo's partitioning, an important consideration when conjunctively managing surface water and groundwater is the degree of connection between the two water resources – or the overall resource *connectivity*. 'Conjunctive use' refers to the way in which water resources are managed, whereas a 'connected system' refers to an environment where surface water and groundwater are effectively one connected resource. Most conjunctive use systems use the connectedness of the systems to the advantage of the user; however, it is not a necessary feature that it is naturally connected. Engineered intervention can modify the degree of connectedness where it is desired and economically beneficial.

It is also important to note that fundamentally, connectivity has nothing to do with conjunctive management. One is a physical attribute of the water system; the other is a form of management. However, they are related in that recognition of connectivity provides the context and framework within which conjunctive management should be planned and undertaken.

When groundwater is extracted from a connected system, it may induce recharge from the surface water body, reducing the volume of available surface water. In all circumstances, however, the important consideration for management is the time lag for the effects of use of one resource to be transmitted to the other resource, regardless of how natural or engineered the connectivity. Where time lags are long, specific management challenges are evident and present major impediments.

Similarly, when surface water is diverted from a connected system it can reduce aquifer recharge and therefore the availability of suitable quality groundwater for extraction. If surface water and groundwater are managed separately in connected systems, care must be taken to avoid 'double accounting' when allocating surface water and groundwater from the one connected resource.

Whilst the aquifer provides a natural storage system to source groundwater during periods of demand, optimal management may take advantage of unutilised storage capacity through Managed Aquifer Recharge (MAR) whereby recharge is enhanced for later recovery. From a conjunctive use perspective, such a management approach enables surplus surface water to be captured (during high flow events) and utilised at times when the dam or streamflow is depleted or when water is required for other purposes. Groundwater recharge enhancement can be via injection down recharge wells, storage of water in infiltration basins or slowing the natural flow of surface waters to induce additional groundwater recharge (Table 1). An example of this approach is found on the AI Battinah coastal plain of eastern Oman where highly episodic wadi flood flows are captured by dams and the retained water is encouraged to recharge the productive gravel aquifer underlying the area. However, in general, aquifers rarely offer large enough storage capacity for absorbing large volumes of flood water in a short period of time (FAO 1995). The use of artificial recharge (or MAR) as a management option couples the attributes of the aquifer system with those of the surface water system without relying upon the natural hydrological regime of the water cycle. In effect, it decouples the need for physical connection between surface water and groundwater resources through engineering interventions. MAR as an adjunct to conjunctive management would in most cases only be likely to occur through coordinated planning which may range from village scale low technology water harvesting approaches, to technically sophisticated approaches (as increasingly being adopted in the developed world). Irrespective of the degree of technical sophistication, the planning requirements associated with a successful MAR initiative are such that it is an aspect of conjunctive management that is unlikely to be adopted where spontaneous 'farm scale' conjunctive use prevails.

Туре	General Features	Preferred Application			
Water harvesting	Dug shafts/tanks to which local storm runoff is ledunder gravity for infiltrationFieldsoil/waterconservationthroughterracing/contour ploughing/afforestation	In villages of relatively low-density population with permeable subsoil Widely applicable but especially on sloping land in upper parts of catchments			
In-channel structures	Check/rubber dams to detain runoff with first retaining sediment and generating clearwater Recharge dam with reservoir used for bed infiltration and generating clearwater Riverbed baffling to deflect flow and increase infiltration Subsurface cut-off by impermeable membrane and/or puddle clay in trench to impound underflow	etain runoff with first rating clearwaterIn gullieswith uncertain frequency and high stream slopeervoir ervoir used for bed earwaterUpper valley with sufficient runoff and on deep water-table aquiferect flow and increaseWide braided rivers on piedmont plain Only wide valleys with thin alluvium overlying impermeable bedrock			
Off-channel techniques					
Injection wells	Recharge boreholes into permeable aquifer horizons used alternately for injection/pumping	ns Storage/recovery of surplus water from potable treatment plants			

Table 1 Summary of types of aquifer recharge enhancement strategies (Foster et al. 2003)

At the general level the benefits attributed to optimising conjunctive use of surface and groundwater have been investigated over many years through theoretical modelling and studies of physical systems. These benefits take the form of:

- Economic gains
- Increases in productivity
- Energy savings
- Increased capacity to irrigate via larger areas
- Water resource efficiency
- Infrastructure optimisation

However, there are few published analyses of the actual socio-economic benefits that can be attributed to the implementation of conjunctive use management in specific irrigation commands. This is a major impediment to further communicating the positive messages regarding conjunctive use. However, an example of such studies includes Bredehoeft and Young (1983), who modelled a twofold increase in net benefit arising from conjunctive management. Another is the Agriculture and Rural Development Group, World Bank (2006), which reported a 26 percent increase in net farmer income, substantial energy savings, increased irrigation and substantial increase in irrigated crop area for Uttar Pradesh, India, as a result of conjunctive management of monsoon floodwaters in combination with a regional groundwater system.

Concepts and misconceptions of conjunctive use: systems that occur spontaneously and systems that are planned

The introductory section of this paper highlights the two fundamentally different in approaches to conjunctive use management, however, there is a continuum in the way that conjunctive management evolves from spontaneous (or incidental/unplanned) conjunctive use at one end, to planned conjunctive management and use at the other.

Planned conjunctive surface water and groundwater management and use is usually practiced at the state or regional level and can optimise water allocation with respect to surface water availability and distribution, reducing evaporative losses in surface water storages and minimising energy costs of irrigation in terms of kWhr/ha (Foster et al. 2010). Planned conjunctive management is best implemented at the commencement of a development although experience has shown optimal outcomes may be difficult to achieve when attempts are made to redesign and retro-fit the approach, once water resource development is well advanced.

Where groundwater and surface water is used conjunctively in various parts of the world, spontaneous use prevails. Foster and Steenbergen (2011) emphasize that spontaneous conjunctive use of shallow aquifers in irrigation-canal-commands is driven by the capacity for groundwater to buffer the variability of surface water availability enabling:

- Greater water supply security;
- Securing existing crops and permitting new crop types to be established;
- Better timing for irrigation, including extension of the cropping season;
- Larger water yield than would generally be possible using only one source;
- Reduced environmental impact; and
- Avoidance of excessive surface water or groundwater depletion.

Foster et al. (2010) report that the most common situation in which spontaneous conjunctive use of surface water and groundwater resources occurs is where canal-based irrigation commands are:

- Inadequately maintained and unable to sustain design flows throughout the system;
- Poorly administered, allowing unauthorized or excessive off-takes;
- Over-stretched with respect to surface water availability for dry season diversion; and
- Tied to rigid canal-water delivery schedules and unable to respond to crop needs.

Additionally, spontaneous conjunctive use is also driven to a large degree by poor reliability of water quality in surface water supply cannels. Wells become an insurance against this unreliability. Poor water quality is a common factor at the tail of most irrigation canal systems and usually reflects poor infrastructure maintenance. These factors lead to inadequate irrigation services. As a consequence, the drilling of private water wells usually proliferates and a high reliance on groundwater often follows (Foster et al. 2010).

Foster and Steenbergen (2011) report spontaneous conjunctive groundwater and surface water use in Indian, Pakistani, Moroccan and Argentinean irrigation-canal commands which have largely arisen due to inadequate surface water supply to meet irrigation demand. Many other examples from developed countries also show that it is not simply a developing country problem – it is approaching an inherent problem wherever canal-based irrigation is practiced and where there are challenges in terms of reliability of water supply and quality.

In summary, the spontaneous approach to the conjunctive use of surface and groundwater sources reflects a 'legacy of history'. The focus for green field irrigation developments is primarily access to water, rather than the efficient and optimal use of that water; a consideration that does not gain attention until competition for water resources intensify. Advancing beyond the farm-scale spontaneous access to each water source to a planned conjunctive management approach provides significant technical, economic, governance, institutional and social challenges.

Types of Aquifers

Conjunctive use can be practiced in a large number of combinations of surface water and groundwater regimes. Generally, the surface water systems are similar in that they usually have high annual flow volumes and tend to be regulated perennial rivers. Groundwater systems, however, show much more variation, though there is a distinction between those integrated resources systems where conjunctive use has developed spontaneously and those where it is planned.

Planned conjunctive use systems can be developed on most groundwater regimes where there is adequate storage and well yield to enable efficient utilisation of both the supply and demand side of the equation. The only distinction, effectively, is the degree to which the aquifer system provides a substantial natural connectivity to the surface water system, compared with those where constraints in hydrological linkages require significant engineering to overcome limitations in connectivity. That is, where the degree of connectivity between surface water and groundwater is poor or limited, engineered solutions can be used to transfer water from one resource to another. Within such aquifers, these inherent conditions may require MAR schemes to be adopted, sometimes on a large scale, subject to economic viability and a range of attributes of the aquifer/source water required for feasible MAR. Such planned and engineered solutions ultimately are dependent on the level of investment available by either government or the private sector, and the productivity benefits that can be achieved.

The types of aquifers involved in conjunctive use regimes that are spontaneous in nature are usually restricted to types that exhibit certain attributes. Generally, such systems are broad regional alluvial aquifers that either have good connection with associated large rivers or with irrigation command areas, both of which have the potential to provide a significant source of recharge.

Previous work has documented that the potential for conjunctive use varies considerably with the type of aquifer involved (Foster *et al*, 2010). These types can be partitioned into four major groupings (

Table 2).

Table 2: Aquifer typology (after Foster et al, 2010)

Aquifer Type	Example location		
Upstream Humid or Arid Outwash	Indian Punjab-Indus Peneplain,		
Peneplain	Upper Oases Mendoza-Argentina,		
	Yaqui Valley, Sonora-Mexico		
Humid but Drought-Prone Middle Alluvial	Middle Gangetic Plain–India,		
Plain	Middle Chao Phyra Basin-Thailand		
Hyper-Arid Middle Alluvial Plain	Middle Indus Plain-Pakistan,		
	Lower Ica Valley-Peru,		
	Tadla – Morocco,		
	Tihama - Yemen		
Downstream Alluvial Plain or Delta with	Ganges Delta- Bangladesh,		
Confined Groundwater	Lower Oasis Mendoza-Argentina,		
	Nile Delta-Egypt		

This typology was further refined (Foster and van Steenbergen, 2011: Figure 1) to include variation associated with position in terms of the longitudinal profile of the alluvial system; namely, outwash and peneplain, floodplain and coastal plain. Each of these settings provides a different style of aquifer material, depth to watertable and surface water-to-groundwater connectivity.

Clearly, there are some minimum requirements that will act as a threshold for groundwater to be seriously considered as part of a conjunctive use system. These requirements relate to the aquifer attributes that control both the size of the resource, the rate at which it can yield groundwater and the economics of doing so. That is, aquifer size (storage ability), aquifer or basin effective hydraulic conductivity and the depth to the watertable/potentiometric surface are critical. So too is water quality.

Highly versus poorly connected systems

When groundwater and surface water are hydrologically connected, the interchange of the resource between the systems requires consideration during the management process. Accordingly, it is an aspect that must be considered within a conjunctive use framework, as it can shape the options and hence optimal approach to conjunctive management.

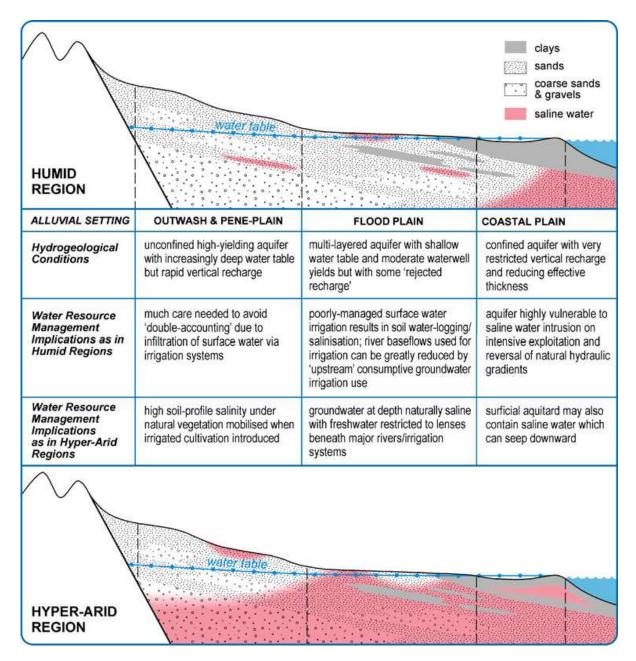


Figure 1: Schematic long-profile of a typical alluvial groundwater system in a humid region detailing the variation in groundwater-surface water connectivity and salinisation hazards (from Foster et al, 2011)

Connectivity is comprises two important components – the degree of connection between the two resources and the time lag for extraction from one resource to impact upon the other. A highly connected resource would be one where the degree of connection is high and the time lag for transmission of impacts is very fast. A fundamental tenet of connectivity understanding is that essentially all surface water and groundwater systems are connected and that it is just a matter of time for impacts to be felt across the connection. An important exception to this truism is that of canal dominated irrigation commands where the watertable is below the level of the water level in the canal system or where the watertable is shallow and capturing evapotranspiration. In such areas recharge may be dominated by irrigation-induced rootzone drainage, and hence vertical unsaturated zone processes control the interaction/connectivity process. In these latter areas, the canal distribution systems may provide a significantly reduced contribution to groundwater extraction.

A large body of research and investigation has been undertaken on the issue of connectivity and this will not be dealt with in any detail here. The salient issue for conjunctive management, especially in a planned environment, is to understand the nature of connectivity as a factor in resource use optimisation and to ensure that connectivity is understood when considering water resource accounting in a conjunctively managed water system.

Figure 2 provides examples of connected gaining and losing streams and streams that fluctuate between these two situations (a, b and d respectively) and indicates that the head difference between the river and the aquifer determines the direction of flow. The rate of flow between the river and aquifer will depend on the hydraulic conductivity of the aquifer and the hydraulic conductance of the bed of the river. Figure 2 (c) provides an example of a stream that is connected to the adjoining aquifer through an unsaturated zone; this situation is usually found in arid areas. The interchange of water between surface water and groundwater is controlled by the unsaturated zone hydraulic conductivity (SKM, 2011).

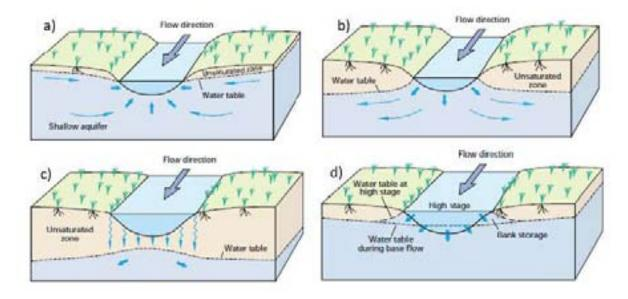


Figure 2 Connectivity relationships: a) gaining connected system; b) losing connected system; c) disconnected system; d) fluctuating connected / disconnected system (modified after Winter *et al*, 1998)

The timing of the impacts is very important. Bredehoeft (2011) has shown that it is important to water resources managers whether the impacts from groundwater pumping on a stream occur within an irrigation season, or over a longer period. Connectivity will control the timing for groundwater recharge and it will control the timing of changes in discharge from groundwater to the streams due to groundwater abstraction.

Figure 3 shows a simple example of the relationship between groundwater pumping and the timing of impacts felt in a connected surface water system. In this hypothetical example, the full impact time (t_{100}) has not been specified, but it can vary from very short (days) to very long (many decades). It is important to attempt to understand or calculate the likely t_{100} time so impacts can be accounted for within integrated water resource plans.

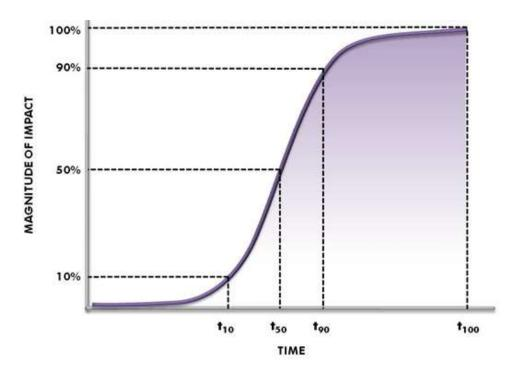


Figure 3 Simplified groundwater pumping time and impact relationship

Within connected systems, groundwater abstraction will therefore induce aquifer recharge from the surface water body reducing the volume of available surface water, although as shown in Figure 3, the magnitude of the impacts will be a function of time, which in turn will be dependent upon the properties of the associated hydrology. Similarly, when surface water is diverted from a connected system it can reduce aquifer recharge and therefore the availability of suitable quality groundwater for extraction. If surface water and groundwater are managed separately in connected systems, care must be taken to avoid 'double accounting' where the same volume of water potentially attributed to both the surface and groundwater resource. This issue of double accounting is explored in more detail later in this paper but it is worth noting within this section that it is generally reflected in situations where streamflow leakage is accounted both as streamflow and as groundwater recharge. Similarly, baseflow can be accounted both as groundwater discharge and as normal streamflow.

In cases where the two water resources are highly connected with short timelags, conjunctive management may be supported by a transparent water accounting framework that is able to be reported on for both surface and groundwater on an annual basis. It may provide flexibility in the way in which surface and groundwater is allocated on an annual basis, and could facilitate the development of a robust two-way water trading regime between the groundwater and surface water system, providing third party impacts are understood and effectively managed.

Conjunctive management within an environment where surface and groundwater systems are poorly connected is unlikely to provide such a degree of integration. Whilst there are opportunities for integration (such as the application of MAR discussed previously) and taking advantage of the unique attributes of groundwater and surface water such as storage, distribution and reliability in dry periods (also identified earlier), the opportunities and benefits that have the potential to arise from conjunctive use will be different, reflecting differences in the hydrological environment. In other words, within poorly connected systems, conjunctive management will be framed around the task of complementary and integrated management of water use, without the need for such integration to consider hydrological linkages of the water sources. This is modified, however, where engineered solutions enable better (anthropogenic) connection between the two parts of the water system.

Salinity control as a driver

A major benefit (and contributing driver) to the establishment of conjunctive use in irrigation commands is watertable control, and ensuing soil salinity management. As has been shown throughout India and Pakistan, groundwater extraction from unconfined aquifers supports the management of soil salinity by providing an opportunity for leaching of accumulated salts. In these cases, the factors discussed above that drive development of the groundwater system (primarily hydraulic conductivity) are not as important as are the benefits of sub-surface drainage. It is important that governance arrangements clearly acknowledge these benefits where applicable, and that planning also considers the management of salt where abstracted water supplies are integrated into the supply system.

Technical and management differences between surface water and groundwater

The characteristics of the two primary water sources associated with conjunctive use and management (i.e. groundwater compared with surface water) are inherently different; differences that must be appreciated when optimising their use. A summary of typical characteristics associated with groundwater and surface water resources is provided in Table 3.

Characteristic	Groundwater	Surface water
Response time	Slow	Quick
Time lag	Long	Short
Size of storage	Large	Small
Security of supply	High	Low
Water quality	Poor	Good*
Spatial management scale	Diffuse	Linear
Ownership	Private	Public
Flexibility of supply	Very flexible	Not flexible

Table 3 Typical characteristics of groundwater and surface water

*Whilst surface water supplied within irrigation areas is generally of a higher quality than groundwater, it is worth noting that surface water quality often deteriorates toward the downstream end of the distribution system if the irrigation delivery system receives drainage return flows. This applies particularly in areas where drainage systems are subject to saline groundwater inflows.

Given the extent and diversity of irrigation systems covering a vast range of physical environments throughout the world, there will be many situations where the characteristics of the surface/groundwater components of local water resources will not be represented by the 'typical' characteristics presented above. Nonetheless, physical differences and differences in the history of development of the two resource types provide both challenges and benefits to conjunctive management and use. To make progress on conjunctive management, the specific characteristics of groundwater and surface water in the target region must be assessed. Such an assessment includes the social, economic and environmental aspects (the so-called *triple bottom line*) so as to evaluate how the particular characteristics of the hydrological environment can be integrated to achieve optimum outcomes. It is almost mandatory in current times to ensure that water resource management is undertaken not only in an integrated manner, but also cognisant of triple bottom line issues.

Overview of major irrigation systems throughout the world where both surface water and groundwater are used

Generally, conjunctive use, especially in the spontaneous bform, has developed on the major alluvial plains and their associated aquifers of the world (as discussed above). Foster *et al* (2010) contend that the abovementioned settings, together with variations of average rainfall and geomorphological position, control the potential for conjunctive use for irrigated agriculture. A further driver appears to be water availability, or more pertinently, water scarcity – the pressure to find and utilise other water sources increases as water becomes scarce. Nevertheless, the scale of the adoption of conjunctive use is generally controlled by the scale of the groundwater system.

Historically, surface water has been the primary source in the majority of such systems, with groundwater providing an alternative source when surface water availability is low, particularly during periods of drought. However with increasing demand for water, the value of groundwater is achieving greater recognition, becoming in many areas an important primary source of water supply for irrigation. The increased value for groundwater more generally has been driven by growth in irrigated areas that were traditionally supplied from surface water, and hence increasing the demand from these historic sources.

The use of groundwater for irrigation has generally increased worldwide (in some cases exponentially) since the 1950s. For instance, surface water withdrawals accounted for 77 percent of all irrigation in the UK in 1950; but with increasing groundwater development, declined to just 59 percent by 2005 (USGS, 2011). Similar patterns are apparent in the developing world although surface water canal commands generally remain at the heart of irrigated agricultural districts, with groundwater being used mainly in times of surface water shortage.

There are a number of different factors influencing increased groundwater extraction with the dominant drivers being a function of local circumstance. Some of these important drivers are presented in Table 4. Also included in this table are factors that have contributed to users maintaining surface water as their sole source of supply.

Table 4 Summary of drivers for sole use of groundwater or surface water resources

Drivers of	Groundwater Resource	Surface Water Resource
Resource Use	Groundwater Resource	Surface Water Resource
Resource Ose		
Variable climate	A highly variable climate will typically favour users of groundwater resources, as groundwater characteristically provides a	
	higher reliability of supply than surface water.	
Poor surface	Poor surface water quality (often generated by	
water quality	the irrigation system itself) will favour	
	groundwater use.	
Poor		Surface water will remain the dominant
groundwater		resource when groundwater quality is
quality		poor.
Lack of adequate	Gaps or failures in infrastructure (or in its	
infrastructure	operation and maintenance) that delivers	
	surface water to users will favour groundwater	
	use.	
Depth of		Groundwater resources found at
groundwater		significant depths below the surface
resource		will incur significant pumping costs and
		hence often favour the use of surface
		water resources.
Traditional	Users of multi-generation farming practices	Users of multi-generation farming
farming practices	that were established using a sole water supply	practices that were established using a
	are likely to be reluctant to incorporate a	sole water supply are likely to be
	different water source into their traditional	reluctant to incorporate a different
	practices.	water source into their traditional
		practices.
Discovery of a	The discovery of a new groundwater resource	
new	will drive groundwater use; particularly in well	
groundwater	developed systems where surface water	
resource	allocations have been capped. This is especially	
	so if there are fewer regulations on	
Economic value	groundwater use.	If the economics in terms of farm
	Where economic return is significant, investment into obtaining additional water	
associated with	from a groundwater resource is more likely to	income are distorted towards surface
production	occur.	water use, farmers will be reluctant to
		incur additional cost to change water
	Subsidiand anarry casts of sumpling and	sources or use.
Energy pricing	Subsidised energy costs of pumping can encourage groundwater use	
	Cheodrage Broundwater use	
		l

Technology advances	Advances such as managed aquifer recharge mean that utilisation of groundwater resources is often more feasible due to an increase in the volume of available water and security of supply. Also advances in pumping technology can encourage groundwater usage.	
Irrigator education and understanding	A lack of irrigator education and understanding of the benefits of conjunctive groundwater and surface water use can inhibit deviation from groundwater supply as a sole resource.	A lack of irrigator education and understanding of the benefits of conjunctive groundwater and surface water use can inhibit deviation from surface water supply as a sole resource.
Institutional structures	Unless there is a genuine commitment at a national level to implement policies and allocate resources that will positively stimulate a change towards conjunctive use – surface water or groundwater (whichever is currently favoured) will remain the primary water source for users.	Unless there is a genuine commitment at a national level to implement policies and allocate resources that will positively stimulate a change towards conjunctive use – surface water or groundwater (whichever is currently favoured) will remain the primary water source for users.
Shallow watertable mitigation	Large volumes of irrigation recharge can lead to artificially high water table levels, which threaten surface and groundwater quality and the environment itself. Government incentives that encourage groundwater use as a mitigation measure ultimately drive groundwater use.	

In surface water irrigation commands, there can be differences in water security based on how close the particular farm off-take is to the primary diversion canal, especially where the delivery infrastructure is operated (or performs) in an inefficient manner. Those close to the primary source (termed the Head of the irrigation command) are likely to benefit from regular supplies whereas those at the end of the delivery system (the Tail) are subject to the efficiency of the delivery canals and the compliance of other farmers to access rules. In some cases the quality of the delivered water will deteriorate as the delivery system also sources groundwater discharge from irrigation induced shallow watertables. In such cases, individual wells become an insurance policy against both diminished and uncertain supply and poor water quality.

Lessons learnt about governance

This paper is essentially about the governance approaches that are required to implement conjunctive use management in irrigation commands. Groundwater governance is defined here as the process by which groundwater resources are managed through the application of responsibility, participation, information availability, transparency, custom and rule of law. It is the art of coordinating administrative actions and decision making between and among different jurisdictional levels – one of which may be global (adapted from Meganck and Saunier, 2007).

There are different implications for governance arrangements depending whether one is retro-fitting planned conjunctive use to an existing irrigation command, or whether it is being developed in a *greenfields* situation.

These will be further developed in a following section, but it is useful to summarise the commonality of current approaches/lessons at this point.

In both cases, the following will be required:

- institutional strengthening to ensure that integrated water management occurs, together with explicit decisions about system management and operation. Institutionally, international experience is that surface water management is almost always separated from groundwater management, though they may share the same 'head' institution or governing authority. It is the authors' view that major institutional reform is required to bridge this 'divide' not just in name but through planning behaviours and operational arrangements;
- commitment to sustainability objectives (that target environmental, social and economic outcomes);
- decisions about future investment in infrastructure and cost recovery;
- strong policy and legislative leadership to drive a planned approach, within a compliance culture;
- clear and robust implementation/delivery mechanisms to ensure the central planning/policy approach can be taken through to on-ground action;
- participatory involvement by the grass-roots water users and related stakeholders; and
- technical knowledge of the surface water and groundwater systems to enable efficient use of both resources, and capacity building to apply this technical knowledge.

However, irrigation commands where spontaneous conjunctive use has evolved over time will also require a significant investment in planning to enable integration of opportunistic pumping within the optimal conjunctive use framework. This will require (in addition to the above):

- establishment of institutions that provide complementary planning and regulatory functions;
- modification of current behaviour, that may be achieved through;
 - implementation of a compliance management framework
 - potential use of either market instruments or direct incentives to encourage/effect farmer change; and
 - targeted extension programs that through education and demonstrations enable farmers to realise the on-farm benefits to be provided by the planned approach.

Because spontaneous conjunctive use has usually evolved over time, policy objectives such as sustainability may not be fully evident or understood, unless serious resource depletion is already placing physical constraints on access. Regulated reductions in access may therefore create tensions, highlighting the value in improved understanding by irrigators, and the value in stakeholder involvement within the planning process.

Where conjunctive use has grown up spontaneously around a previously surface water dominated irrigation command, one might expect management to be somewhat centralised and rigid. Where it has grown around a strongly groundwater dominant irrigation command, management approaches may be less rigid and more informal, to the point where there is little regulatory control. Each of these end members will represent particular challenges in achieving a governance model that is able to support a technically robust and appropriately managed conjunctive management model.

Part 2: Diagnostic

3. Examples of successes and failures of conjunctive use

The following sections describe some examples of irrigation commands where conjunctive use of groundwater and surface water resources occur. It draws heavily on the work of GW-MATE (see Foster *et al*, 2010 and related references) and is by no means exhaustive. It is provided as a way of describing the breadth of types of conjunctive use systems currently operating worldwide. It is acknowledged that conjunctive use of groundwater and surface water already occurs in most countries where irrigated agriculture is practiced, both in the developed as well as developing countries. However it is also recognised that whilst conjunctive use is probably the norm more so than the exception, its operation within an integrated water management framework is where adoption is significantly lacking.

It is rare for institutions or commentators to document the failures of conjunctive use management, so the following examples focus entirely on successes. The lack of documentation of failures is in itself a major impediment to this diagnosis and to the development of improved management of conjunctive use of surface water and groundwater.

Uttar Pradesh – INDIA

Foster et al (2010) have described the setting for conjunctive use in Uttar Pradesh State in India, which is categorised as a humid but drought-prone middle alluvial plain hydrogeological setting (

Table 2). The alluvial plains of the Ganges Valley (the Indo-Gangetic Plain) in Uttar Pradesh, India are underlain by an extensive aquifer system holding groundwater that represents as much as 70 percent of overall irrigation water supply. This is one of the largest groundwater storage reserves in the world. Its utilisation as a water resource has primarily arisen in response to reduction in supply and unreliable operation of the irrigation canal systems. The aquifers are directly recharged from infiltrating monsoon rainfall but also indirectly from canal leakage and poor applied irrigation efficiency (i.e. excess rates of field application); a common scenario in such hydrogeological settings.

Increasing groundwater abstraction has resulted in a declining watertable, particularly in high intensity 'groundwater exploitation zones', whereas in other areas (in some cases within 10-20 km), flood irrigation and canal leakage have maintained shallow water tables. The decline in water tables in some areas is correlated with evidence of *irrigation tubewell dewatering*, *yield reduction and pump failure*, *together with hand-pump failure in rural water-supply wells*. Conversely, threats arising from shallow water tables elsewhere are evident in around 20 percent of the land area being subject to shallow or rising groundwater levels, with *soil water-logging and salinization leading to crop losses and even land abandonment*. (Foster et al., 2010).

Protocols for the operation of the distributary canal system exist, but they have not been strictly adhered to in the past, and this has contributed to an imbalance in surface water delivery through the system.

In the light of the challenges posed by rising water tables in some areas, and declines in the water resources elsewhere, in the Jaunpur Branch canal-command area in Central Pradesh a 'more planned conjunctive-use approach' is being implemented. The adopted approach utilises extensive datasets and associated analysis to understand the hydrogeological, agronomic and socioeconomic situation. Strategies include attempts to reduce leakage through maintenance of bank sealing in major irrigation canals, enforcing current operational

codes, promotion of tubewell use in non-command and high watertable areas, and investment into research and specialist extension in *soil salinity mitigation and sodic land reclamation*.

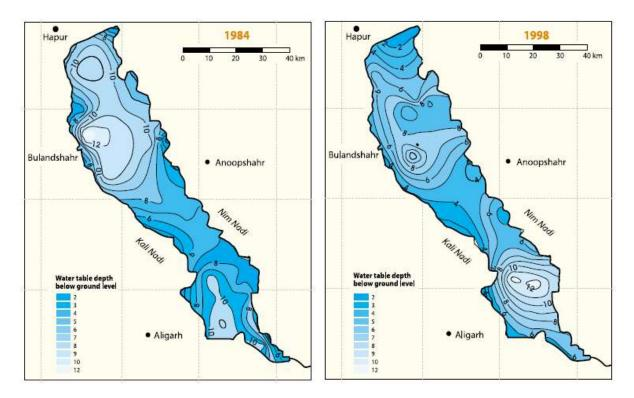


Figure 4: Comparison of watertable depth before (1984) and after (1998) recharge, Uttar Pradesh (from IWMI, 2002). Maps of the Lakhaoti Branch Canal, Utter Pradesh, India, showing post monsoon depth to groundwater before and after recharge management began. Dark blue areas show where groundwater levels are close to the surface.

These activities are being aligned with the pursuit of an appropriate management plan, for which the land surface has been subdivided on the basis of hydrogeologic and agroeconomic criteria into 'micro-planning and management zones'. For each zone a canal reach (e.g. head, mid or tail) is assigned with an indication of current irrigation canal flow and watertable level. The irrigation water service situation, groundwater resource status and groundwater management needs are then identified.

This zoning approach allows targeted management actions that range from encouragement of groundwater use in the head end of the irrigation systems where shallow groundwater levels prevail, focusing upon higher value crops in some areas, and improving canal water availability for those at the lower ends of the system. Collectively, these mechanisms are intended to provide a more balanced approach across the canal command (and beyond) and contribute to a sustainable future for agriculture in the region (Foster et al, 2010). Figure 4 shows the beneficial changes in watertable depth for one such targeted area.

IWMI (2002) describe the situation for the western Indo-Gangetic plain, where, although rainfall ranges between 650 and 1,000 mm annually, only 200 mm naturally percolates through soil layers to recharge underlying aquifers. In this area, like many others in India, groundwater pumping by farmers exceeds recharge (from rainfall and leakage from surface waters (canals and rivers) and application excess). Farmers are at the mercy of monsoon rains which can fail to provide water when and where it is needed. The high concentration of rainfall, over a 3 month period, means the majority of water runs off the already saturated soil. During the dry season, a lack of canal water means a reliance on pumping from groundwater stores which are not totally replenished from the previous year, hence further depletion (mining) of the aquifer system.

A ten year pilot project (the Madhya Ganga Canal Project) undertaken in this area has demonstrated a low cost way of utilising the excess surface water during monsoon season by conserving and rejuvenating falling groundwater reserves. The project involved diversion of 234 m³/s of monsoon waters in the River Ganga to the Madhya Ganga Canal, which feeds both the Upper Ganga Canal system and the Lakhaoti Branch Canal system. Through systems of unlined (unsealed) earthen canals, water is delivered to farmers for irrigation of water-intensive monsoon crop such as paddy rice and sugarcane. The unlined nature of the canal systems and infiltration of excess irrigated water facilitates the recharge of underlying aquifers, in which the watertable was raised from an average 12 m bgl to an average 6.5 m bgl. Simulations showed that without such a conjunctive management approach, levels would have continued to decline to an average depth of 18.5 m bgl over the course of the study.

The conjunctive management of surface water and groundwater has proved productive in terms of the average net income increasing by 26 percent through reductions in pumping costs and improved cropping systems. It has demonstrated a more sustainable system through improved cropping patterns and more reliable and sometimes new (e.g. providing water in previously existing dry pockets) sources of water for irrigation and other uses, such as domestic/industrial supplies. During the dry season, drawdown from groundwater pumping prevents waterlogging and maximises storage space for recharge during the following year's monsoon.

Unused (often lined) drainage canals constructed in the 1950s to control water logging and floods are also being targeted as a means for diverting monsoon waters across India either for irrigation, storage and later use, or recharge to underlying aquifers. Modification of previously lined canals can aid their transformation into temporary reservoirs, where 'check structures' at suitable intervals slow down water flow and increase the aquifer recharge capacity of the carrier (Khepar *et al*, 2000 in IWMI, 2002).

In combination with the use of earthen irrigation canals, use of old drainage networks can maximise water use and storage for very low cost compared to building new infrastructure such as dams (Khepar et al, 2000 in IWMI, 2002).

Mendoza – ARGENTINA

Foster and Garduno (2006) describe the situation in the Mendoza Aquifers of Argentina, which are also highly developed within and outside of existing irrigation-canal commands. The Mendoza Aquifers are characterised by an upstream arid outwash peneplain hydrogeological setting (

Table 2) and are shown diagrammatically in Figure 5. The aquifers are recharged directly from the Mendoza and Tununyan rivers as they emerge from the Andean mountain chain and indirectly from irrigation canals and irrigated fields.

The Departamento General de Irrigacion (DGI) is the autonomous water resource authority responsible for water management in the entire province, down to the primary canals and the delivery of water to Water Users' Associations (WUA). Groundwater abstraction is the main source of water for irrigation outside the command of main canals and is used *to supplement surface water* during *times of critical plant demand and in years of low flow*.

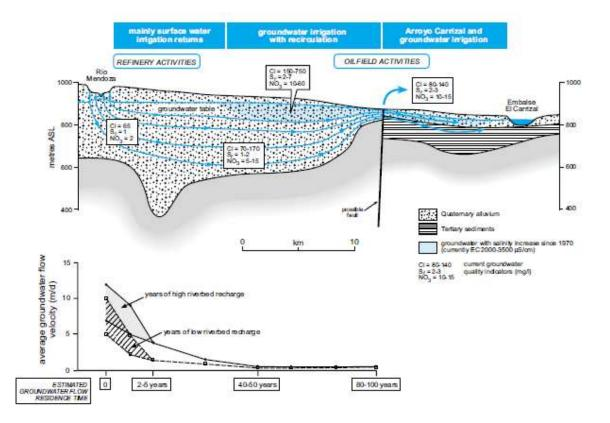


Figure 5: Hydrogeological profile along the flow direction of the Carrizal aquifer system (from Foster and Garduno, 2006)

The DGI's initial approach to groundwater resource management involved:

- encouraging irrigation waterwell drilling in areas outside, and on the margins of, existing irrigationcanal commands; and
- permitting waterwell drilling within surface-water irrigation commands if existing canal allocation did not provide a reliable supply at times of low riverflow and/or maximum plant demand

Although the strategy was generally a success, problems with high and increasing groundwater salinity in two areas of intensive groundwater irrigation started to emerge. Salinity distribution during 2003-2004 suggested the current groundwater flow, irrigation use and return flow were significant contributors to these problems.

In the Carrizal Valley, the expansion of high intensity groundwater use for irrigation of export-quality viticulture and fruit production, while efficient due to application of modern irrigation practices, has put pressure on the groundwater system. Six to seven hundred active production wells were reported in the valley in 2006, with consistently elevated electricity consumption reflecting the high dependence on the wells for agricultural irrigation.

In the Montecaseros zone, the second problematic area, the aquifer system has marked layering into subaquifer units separated by aquitards. Groundwater salinity in the shallowest of these increased substantially between the 1970s and 1995, instigating a shift to extraction targeting deeper sub-aquifers. However, there has been downward migration of saline groundwater, thought to be related among other things to pumping from sub-aquifers the water from which is potentially derived from overlying strata, and less so from poorly constructed and/or highly corroded wells providing conduits for brackish water.

When estimated demand exceeded available resources following continued below average riverbed recharge amidst concerns around falling water tables, increasing groundwater salinity in some areas, competition amongst groundwater users, and between others dependent on downstream groundwater discharge, the Carrizal Valley and Montecaseros zone were declared *groundwater use restriction zones* (GRZ) in 1997 and 1995, respectively.

GRZs have more rigorous waterwell drilling controls aiming to control current, and prevent further, growth of groundwater abstraction. This is while still allowing: construction of more energy efficient (replacement) wells, and reallocation of groundwater resources to high-value uses by purchase and sealing of existing wells with construction of new wells at close-by locations within the same zone, even though water trading is not permitted under provincial water law. 'Sale' of excess surface water is also permitted in GRZs but with the relatively high costs of irrigation modernisation, this is unlikely to be a great incentive to invest in water-saving measures.

The DGI is working towards a *proactive groundwater management and protection* programme to *widen the base of stakeholder participation and foster shared appreciation of problems*. The initial step identified to this end was to *improve scientific understanding of aquifer behaviour*. This has involved significant field work (e.g. intensification of groundwater level and salinity monitoring) to improve understanding of the hydrogeological structure and irrigation well abstraction/use patterns that will inform numerical modelling. Simulating various scenarios should allow evaluation of potential impacts; providing an improved basis for future conjunctive water use management.

Other land and water management measures to improve water use efficiency and minimise the further mobilisation of salinity instigated by DGI include:

- delivering surface water by lined canals/pipeline to increase efficiency, and reduce infiltration to uppermost saline aquifer to avoid watertable rise and increased downward leakage (Montecasero zone);
- providing additional water, from the surface water supply, to salinity affected areas by diverting excess riverflows;
- introduction of drip irrigation techniques;
- backfilling or effectively sealing all disused, poorly-constructed and/or highly corroded waterwells (particularly to avoid transfer of brackish water in the Montecaseros);
- reducing rural electrical energy subsidies;
- policing and reducing illegal pumping;
- increasing riverbed recharge through works in the Mendoza riverbed;
- providing canal water to groundwater only areas;

These measures have had varying impacts on the water balance of the Carrizal Aquifer, which are yet to be fully realised. Some remaining challenges include:

- Groundwater rights have been granted in perpetuity and there is no mechanism to reduce entitlements to support more efficient use of water;
- There is an absence of legal powers and market mechanisms that would enable the transfer of surface water entitlements to areas without access rights;
- Surface water and groundwater have differential cost structures that apply to users; Groundwater users fully finance the associated infrastructure whereas surface water infrastructure has been either wholly or partly subsidised by the State;
- Local water user groups have been focused upon surface water issues and there has been a reluctance to engage in groundwater management issues which would require reorganisation to better reflect the distribution of users. Overcoming this issue is exacerbated by the absence of a

revenue base and the politicisation of the user groups towards maintaining subsidised surface water supplies.

Notwithstanding the above, the Carrizal Valley strategy appeared to be succeeding according to post-2007 monitoring data that suggest partial watertable recovery and groundwater salinity reduction.

Queensland – AUSTRALIA

Hafi (2002) highlighted the importance of taking a multiple water resource system perspective in addressing issues of conjunctive use of groundwater and surface water in the Burdekin delta area, Queensland, Australia (Figure 6). Within this system, there is significant interaction between surface water and groundwater resources and hence complementary policies have been formulated for surface water and groundwater management.

The Burdekin delta is a major sugar production district in Australia and overlies a shallow groundwater aquifer which is hydrogeologically linked to environmentally sensitive wetlands, waterways, estuaries and the Great Barrier Reef. In addition to irrigation supply, the aquifer also supplies potable water for three towns in the delta.

The Burdekin River Delta aquifer consists of sedimentary deposits, up to 100 m below the surface. An important feature of the delta aquifer is that the sediments are not continuous laterally even over short distances. Discontinuity in impervious clay layers exposes the aquifer to infiltration of water from the surface and as a result the aquifer is generally considered unconfined. In terms of the hydrogeological settings defined in

Table 2, the Burdekin falls into the downstream alluvial delta category.

In the delta, surface water is pumped from the Burdekin River and diverted into canals to deliver to recharge pits and channel intrusion areas and irrigation farms (Figure 6). The channel system also delivers water to natural waterways, gullies and lagoons. The aquifer and the extensive canal, gully and lagoon system are collectively used as low cost storage of diverted water and to capture a significant portion of the area's rainfall runoff. When the water diverted from the river is too turbid to be used in recharge pits or in excess of recharge capacities it is made available as a supplementary irrigation supply. In normal years, rainfall recharge from outcrop areas and discharges from flooded rivers are sufficient to recharge the aquifer. However, after several successive years of drought, the aquifer has been depleted to near sea level mainly due to pumping for irrigation and continuous discharge to the sea.

A numerical model was used to identify optimal strategies to conjunctively manage groundwater and surface water resources to maximise their economic value. The model provided solutions relating to the optimal groundwater pumping levels required to manage the groundwater resource such that the water table does not rise to levels that might cause waterlogging in some areas, and does not fall to a level that would permit seawater intrusion.

This decision support tool has proved to be invaluable to water managers in the Burdekin River Delta. It provides information on optimal pumping quotas and the allocation of surface water resources. It further provides a basis for sustainable resource allocation enabling decisions on the immediate use of supplies to meet short term demand, and decisions supporting aquifer recharge for storage and future use.

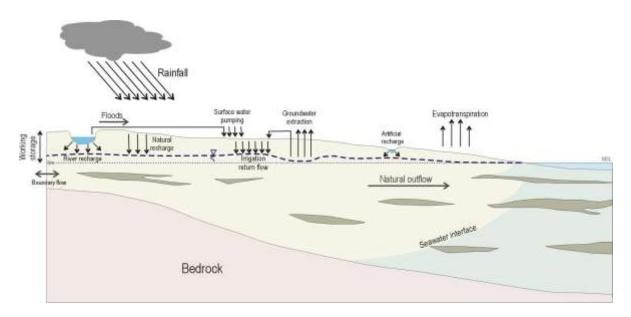


Figure 6 Water budget, Burdekin district, Australia (from McMahon 2002)

The major conjunctive use regions in the Burdekin delta are managed through a separate act of the Queensland parliament. Two separate Water Boards were created covering different regions which are controlled by a Board comprising largely local water users. The Board has substantial powers in the day to day operation of the scheme. The success of the scheme is characterised by strong and clear local "ownership", combined with significant technical support provided by government and has the benefit of a hydrogeologically favourable region of high transmissivity aquifers.

Indus Basin - PAKISTAN

Pakistan's major groundwater resource is located in the irrigated areas of the Indus Basin. The hydrogeological setting can be classified as hyper-arid, middle alluvial plain (

Table 2).

Agriculture is the single largest sector of Pakistan's economy. Due to arid conditions in most parts of the country, the contribution of direct rainfall to the total crop water requirements is less than 15 percent. The huge gap between water availability and demand is bridged via exploitation of groundwater resources.

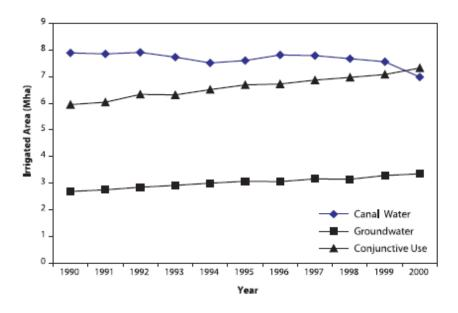


Figure 7: Increasing trend in conjunctive use, Punjab, Pakistan (taken from Qureshi et al, 2004)

Most groundwater exploitation in Pakistan occurs via conjunctive use with surface water. Irrigated agriculture using only groundwater is limited mainly to three situations:

- areas not supplied by canal commands
- small systems outside the Indus Basin
- at the tail end of canal commands that have lost access to surface water through inequitable distribution of canal water supplies.

The most productive areas of the Indus Basin commonly incorporate conjunctive use of canal water and high to medium quality groundwater. Conjunctive use of groundwater and surface water allows farmers to cope with the unreliable surface water supplies and to achieve more secure and predictable yields.

However there are adverse impacts of conjunctive use where poor quality groundwater is utilised adding large amounts of salt in the root zone, and hence causing additional salinisation problems to those arising from shallow water tables. In some areas, the salinity of the groundwater resource is such that there is full reliance upon canal deliveries to sustain irrigated agriculture.

Even in areas where groundwater is deemed to be usable, the brackish nature of the resource commonly requires mixing with surface water prior to application to crops. However Qureshi et al. (2004) noted that farmers are not fully aware of the ratios required when mixing the two water types and hence negative consequences of irrigating with high salinity water have been observed.

The ratio of surface water and groundwater conjunctive use in irrigated agriculture identified in research undertaken by Murray-Rust & Vander Velde (1994) averaged 2:5 throughout the distributary canal command, resulting in an average irrigation water EC of 1,400 μ S/cm. This value exceeds the current international standard that sets the upper limit for 'good' quality irrigation water at EC 700 μ S/cm. To bring that average water quality condition down to 1,000 μ S/cm (still higher than the maximum value recommended by international standards) an average canal-tubewell water conjunctive use ratio of 3:4 would be required. Assuming no change in the total volume of irrigation water used in the command area, this means that the volume of canal water would have to be increased by more than 50 percent and the volume of pumped groundwater reduced by more than 20 percent of current volumes.

In addition to the technical issues, institutional challenges are also significant. Murray-Rust & Vander Velde (1994) highlight that to halt the declining trend in sustainability of Pakistan's irrigated agriculture "Pakistan's public agencies and supporting research institutions must begin shedding this 'historical baggage', reorganize internally and establish functional, working linkages with one another".

Other Examples

Sahuquillo (2005) discusses a number of examples under the theme of alternate use of groundwater and surface water for irrigation in a more general discussion of conjunctive use. These examples are from the Mediterranean Basins of Spain and the Central valley of California.

In the Spanish basin examples, Sahuquillo (2005) reports on the evolution of conjunctive use as a process associated with the expanding irrigation industry during wet years via surface water diversions. As groundwater resources were identified through the region, more and more groundwater abstraction was incorporated into the system. In response to an expansion in the irrigated area, more intense use of surface water during wet years increased, leading to substantial increases in overall use. These examples demonstrate a bottom up approach that was proposed and implemented by the irrigators which have now been incorporated into legally sanctioned schemes.

Sahuquillo (2005) discusses in more detail the status of the Mijares Basin, near Valencia, Spain. The basin is characterised by large surface water reservoirs situated over a karstic limestone aquifer, with resulting high leakage rates to groundwater. In addition, the Mijares River also leaks and recharges the local alluvial watertable aquifer. Surface water or groundwater is used as the water source depending on water availability, both in stream and in storage. The beneficial aspect of the relationship between surface water and aquifer is that whenever more surface water is available, and hence irrigators are using from this source, recharge rates to the groundwater system are higher. This provides a natural counter-cyclical process where the groundwater resource is recharged during periods of low groundwater demand.

Bredehoeft (2011) provides some examples of conjunctive use operation in the western United States as part of a more general discussion of conjunctive use. The examples highlight the situation where surface water was generally first developed and used to its maximum to undertake irrigation – usually fully developed by the early 1900s. Bredehoeft points out that a large number of these river valleys contained alluvial deposits whose groundwater systems were well connected to the rivers. As surface water was fully appropriated, and as knowledge of the groundwater systems grew, groundwater became the new water source and development followed, in a generally unregulated fashion. Institutions to manage abstraction have evolved over time, however, they have generally favoured the prior rights to water and required the newer water users, that is, the groundwater users, to provide *new* water to offset their pumping impacts. Consideration of opportunities to solve these challenges does not appear to have explored conjunctive resource management.

Pulido-Velazquez et al (2004) and to a certain extent Sahuquillo (2005) discuss an interesting adjunct to the idea of conjunctive use. Both sets of authors provide examples of conjunctive use occurrences where the surface water resource is used to artificially recharge the groundwater resource. Pulido-Velazquez et al (2004) discuss the situation in Southern California, though associated with water supply projects for metropolitan areas rather than irrigation, and Sahuquillo discusses examples associated with treated waste water near Tel Aviv, Israel, and Barcelona, Spain. Whilst not directly relevant to irrigation supplies, they do demonstrate a further type of conjunctive management that could be implemented elsewhere, presumably subject to cost.

These examples highlight a common history and common challenges. In nearly all cases where conjunctive use is being practiced (either spontaneously or in a planned manner) surface water was the dominant historical water source. Either through expansion, technology uplift, new knowledge or deteriorating water access/quality there were moves towards incorporating groundwater into the water management system. This

was done either within a regulatory environment (with varying degrees of compliance) or it was done spontaneously by individuals. The development of both water sources brings into juxtaposition the inherent difference between surface water and groundwater. Surface water is predominantly a State owned or managed "good" that in most cases is heavily subsidised via direct infrastructure spending as a part of national agricultural or food security policy. Groundwater, on the other hand, is rarely State owned and managed and does not usually attract the same level of subsidy. In other words, the management of groundwater and surface water are commonly underpinned by different philosophies, differences that arguably are a significant impediment to progressing conjunctive management.

The main impediments to planned conjunctive use identified by Foster et al (2010), as summarised from their work on examining a number of global examples of conjunctive use, are:

- the often disconnected responsibilities for water management between surface water and groundwater departments at various levels of government. This usually results in a failure to understand the integrative benefits of holistic resource management;
- lack of information regarding conjunctive use management that can be used to influence and educate both politicians and the general public about conjunctive use benefits;
- inadequate knowledge of the degree to which privately-driven groundwater use is practiced in irrigation commands, its benefits and its risks.

4. Scope for securing social and environmental benefits through conjunctive use schemes

It is often instructive to consider where a particular approach has succeeded compared with examples where sub-optimal outcomes have been apparent. In order to gain such insight, a common understanding as to what success means within the context of conjunctive management is required.

The thread of this paper, based on others' work (primarily that of Foster and others) is that planned conjunctive use management should be a clear objective wherever both surface and groundwater resources are available. As alluded to earlier, whilst there are few examples that demonstrate effective implementation of planned conjunctive use management, spontaneous conjunctive use is common. The apparent widespread evidence of this spontaneous conjunctive use suggests that substantial financial benefits are being realised by irrigators otherwise the practice would not prevail.

Two end members of a possible continuum between successful attempts to retro-fit conjunctive use management (which by its very nature must be planned) and areas where it is not possible to retro-fit are proposed as Utter Pradesh in India and the South Platte Valley in Colorado, USA, each of which is discussed below.

In Utter Pradesh, a planned approach was implemented at the regional scale aimed at effecting changes to the water supply/demand balance by considering the nature of the complete water cycle for the area and how this behaved spatially and temporally. A series of actions were then undertaken to optimise the existing infrastructure so as to enable a larger amount of water to be accessed in a more efficient manner. It seems there was little in the way of State-sponsored investment and no apparent changes to management and/or regulation levels. However local ownership was focussed on increasing the total water availability. The benefits of these actions have been widely reported.

Conversely, within the South Platte River valley of Colorado, the focus upon conjunctive management has been to apply existing regulations around water rights to groundwater abstraction and use rather than considering appropriate reforms that may assist in delivering broader and longer term water management outcomes. As Bredehoeft said (and has been reported above) "Effective conjunctive management can probably only be accomplished by an approach that integrates the groundwater and surface water into a single institutional framework; they must be managed together to be efficient. Current institutions based upon the present application of the rules of prior appropriation make conjunctive management not practical." This is because the existing surface water rights are strongly maintained and enforced by the relevant water authorities and consequently groundwater is not able to be used in an unencumbered conjunctive use sense.

If these two high level summaries reflect the broader experience related to conjunctive use management then the key to successful implementation is complex and probably reliant on a mix of institutional, social, technical and economic factors that vary at the local to sovereign level.

The social, technical and economic factors require consideration within the local context, as they are critical to developing the optimum management arrangements. However the optimum approach may prove to be purely theoretical if implementation is inhibited by existing institutional or policy structures. This specifically applies to the legal "ownership" of water rights, the ability of local bodies or water user associations to make day to day decisions and the ability to undertake effective planning for conjunctive use.

How to avoid double accounting

As previously discussed in this paper, 'double accounting' relates to the dual allocation of a single parcel of water. It is a common occurrence throughout the world due to the evolution of water resource development and associated regulatory arrangements, and reflects either an absence of a proper water resource assessment, poor understanding of the water balance, or that independent resource assessments have been undertaken for surface water and groundwater. Two common situations occur.

Firstly, when surface water based irrigation causes recharge to the groundwater system. The groundwater recharge is seen as a "loss" from a surface water point of view. A typical water resource management response may be to invest in improved sealing canals or constructing pipelines, however this may not be the most efficient response. In situations where groundwater recovery is financially viable, a more efficient approach may be to utilise aquifer storage capacity and the diffuse distribution of the resource provided by the groundwater system. If in such situations, canal leakage has already been allocated to surface water users, then it should not also be allocated to groundwater users. Instead mechanisms such as trade should be utilised to transfer entitlements from one user to another, and hence maintain the integrity of the water accounting framework. Furthermore, any decision to reduce leakage through canal lining and hence reduce recharge would require revision to the water resource assessment and may require appropriate adjustments to entitlements, particularly if such recharge had been allocated to groundwater users.

Secondly, the classical surface water-groundwater interaction situation is where groundwater discharges to become base flow. Considered in isolation, this may be deemed to be "loss" from a groundwater management perspective and a justifiable basis for allowing groundwater pumping to substantially reduce stream flow. Similarly from a surface water management perspective, the significance of groundwater discharge in maintaining stream flow during the dry season may be poorly recognised. There are many examples in the literature (for example, Evans, 2007) where the implications of not recognising such interaction have contributed to the depletion of rivers around the world. The assessment of the interaction requires an integrated resource assessment with the water balance taking into account all extraction regimes and the consequential impacts on both groundwater and surface water resources.

Eliminating double accounting requires integrating water entitlements with a water balance that reflects the full hydrological cycle, and hence fully appreciating the amount and timing of the interaction between groundwater and surface water. It is also critical to appreciate the temporal variability of the process. In this case it is important that the conjunctive planning time frame be long term, for example 50 years. Short term planning to meet political or social objectives will not achieve effective conjunctive management. There are

some, relatively rare, situations where there is effectively no interaction between groundwater and surface water. In this situation conjunctive management is relatively less complicated, but nonetheless important in terms of achieving optimal water management outcomes.

Is there an economic incentive – at the user scale; at the sovereign scale?

It is clear that there need to be economic incentives to justify the adoption of conjunctive use management at both (or either of) the sovereign or individual level, independent of whether there are strong market drivers operating. As discussed briefly in previous sections of this paper, it is clear that economic gain is made (where it has been assessed and reported) as a result of the adoption of conjunctive use management. This has usually been at the farm gate level in the form of reduced costs and increased income, however economic returns will also be achieved at the sovereign level through more efficient use of the available water resource, lower subsidies to achieve the same production and increased levels of production leading to more regional development opportunities from post-farm gate multipliers. Further work to demonstrate the sovereign level economic gains is probably warranted as part of a program to encourage governments to commit to the institutional and policy reforms necessary to achieve adoption of planned conjunctive management at an irrigation command scale. For effective management, regulatory arrangements will be required to include access entitlements and powers to place restrictions on the timing and volume of water abstraction.

A number of researchers have assessed and confirmed the gains to be made from conjunctive use management (for instance, see Shah *et al*, 2006). Where economic gains have been assessed in investigations and research studies, all show positive results. This knowledge has become a major piece of evidence used to promote the implementation of conjunctive management in recent years.

However, the extent of the analysis of socio-economic benefits at the irrigation command level is limited and mainly held in unpublished reports. It is rare to see detailed analyses of the benefits and costs of conjunctive use; rather the data shows the incremental economic benefits when conjunctive use management is retro-fitted to unplanned irrigation commands. In particular, it is rare to see an analysis of benefit and cost associated with planned conjunctive management, and even rarer to see a discussion of the policy and institutional approaches supporting planned conjunctive use. Very few researchers or commentators provide detail on what policies need to be put in place. It is the authors' view that this is a major impediment to the *socialisation* of the issue across governments.

5. Governance tools that promote the adoption of conjunctive use

A range of management models exist across numerous irrigation developments around the world. Most surface water based delivery infrastructure tend to be in public ownership, while most groundwater relate infrastructure is farm based and hence tends to be privately owned. The different ownership arrangements between groundwater and surface water tend to correlate strongly with the degree of commitment from governments towards management of the resource. This situation is depicted in Table 5.

Table 5 Varying ownership models and degree of management for groundwater and surface water based irrigation commands.

Public	Ownership	of	Part	Public	and	Private	Ownership
infrastructure		Part	Pri	vate	of infras	tructure	
(Government/State		Owne	ership	of			

		Owned)	infrastructure	
Degree of	Highly Managed	Common - usually surface water based	Common	Rare
management	Lightly Managed	Not common	Very common	Not common
No Management Rare		Common	Common - usually groundwater based	

Evidence of the differential attributes presented within Table 5 is apparent when considering specific examples around the world, with such differences being potentially "cultural" in nature. For example, in most parts of India, private ownership of groundwater wells prevails and there is minimal groundwater management (with some notable exceptions) (IWMI 2006). However in circumstances where there is communal ownership of groundwater wells, a stronger management framework is likely, albeit still very locally based.

Well planned conjunctive use is theoretically easier to achieve with public ownership. Conversely, in a private ownership model, stronger regulations and/or sanctions, or appropriate market mechanisms are normally required to support a transition to effective conjunctive management. However the objective should always be tailored towards providing well planned conjunctive use models irrespective of the public/private ownership model, and whether there are centrally regulated or market driven environments.

One obvious market mechanism that should be considered within a planned conjunctive management regime is water trading which requires a water allocation framework that sets limits on entitlements to sustainable levels of take. When the allocation framework has fully committed these entitlements, a trading regime (either explicitly or implicitly implemented) is an effective method to allow for redistribution of water in response to market forces. In a fully integrated conjunctive management model, such trading regimes may enable groundwater to surface water trade (and vice versa) with associated rules necessarily being highly cognisant of the amount and timing of the hydraulic interaction and other attributes of the different entitlements.

Table 6 provides a simple outline of the types of management approaches and attempts to classify approaches based on the degree of connection between surface water and groundwater and the degree of regulation of water resources by the State. The table acknowledges the continuum in (effective) regulation of the water resource and sets out broad approaches.

Degree of connection	Highly regulated	Lightly regulated	Free market
Highly connected	Relatively simple	General management	Low level of
	management rules	rules necessary	management may be
			required. Potential for
			optimal resource use.
Moderately connected	Specific management	Specific management	Specific management
	rules required	rules required	rules required
No practical connection	Need for integrated	More involved	Complex management
	management is more	management necessary	required – some
	important		regulation necessary

 Table 6 Possible management approaches to achieve planned conjunctive use for varying management

 models and degree of hydraulic connection between groundwater and surface water.

Required institutional structures for effective conjunctive use management

Conjunctive use management is not constrained mostly by a lack of technical understanding (though this is an important constraint), but rather by ineffective and incompatible institutional structures, with separate management arrangements almost always established and operated by different institutions. As well, water resources at the sovereign level are often managed by a dedicated agency, whilst irrigation commands are often managed by agricultural agencies or dedicated irrigation command authorities. Overall water resource policy may be set at a jurisdictional scale with the irrigation sector required to operate under the authority of a regulatory agency. This results in a complex mosaic of planning and decision pathways that are not easily overcome in the pursuit of a planned conjunctive management model.

Foster and Steenbergen (2011) acknowledge that: 'In many alluvial systems, the authority and capacity for water-resources management are mainly retained in surface-water-oriented agencies, because of the historical relationship with the development of irrigated agriculture (from impounded reservoirs or river intakes and major irrigation canals). This has led to little interest in complementary and conjunctive groundwater management. Some significant reform of this situation will be essential-such as strengthening the groundwater-resource management function and/or creation of an overarching and authoritative 'apex agency". Similarly Shah et al. (2006) recognise that "Water resources are typically managed by irrigation departments and groundwater departments. There is rarely any coordination between these"

Foster et al. (2010) also emphasise that "The promotion of improved conjunctive use and management of groundwater and surface water resources will often require significant strengthening (or some reform) of the institutional arrangements for water resource administration, enhanced coordination among the usually split irrigation, surface water and groundwater management agencies, and gradual institutional reform learning from carefully monitored pilot projects. Water organizations and agencies often tend to 'mirror' historical water-supply development realities and tend to perpetuate the status quo and find it difficult to grasp conjunctive use opportunities. There is often considerable rigidity, and initial resistance to change."

Add to this a higher level need to align water resource and agricultural strategy at both the sovereign and subregional (irrigation command) level and the enormity of the task becomes apparent.

Bredehoeft (2011) emphasises that effective management of conjunctive use "requires integrated institutions that can plan and sustain the management of the system for long periods". This is because it typically "takes more than a decade for significant changes in groundwater pumping ... to have their full impact on the river" in the US case he studied. He also stresses that in much of the USA the water management legal system based on prior appropriation fundamentally works against conjunctive management: "Effective conjunctive management can probably only be accomplished by an approach that integrates the groundwater and surface water into a single institutional framework; they must be managed together to be efficient. Current institutions based upon the present application of the rules of prior appropriation make conjunctive management not practical."

Conjunctive use management will require major organisational change in water agencies. Furthermore reformed institutions need structures that can operate at the multiple scales with which groundwater, especially, requires.

A recent report for the World Bank (Garduno et al, 2011) discussed that "The promotion of more planned and integrated conjunctive use has to overcome significant socioeconomic impediments through institutional reforms, public investments, and practical measures, including (a) the introduction of a new overarching state government apex agency for water resources, because existing agencies tended to rigidly follow historical sectoral boundaries and thus tend to perpetuate separation rather than the integration needed for conjunctive use; (b) gradual institutional reform learning from carefully monitored pilot projects; and (c) a long-term campaign to educate farmers through water user associations on the benefits of conjunctive use of both canal

water and groundwater, crop diversification, and land micro-management according to prevailing hydrogeologic conditions."

These commentators reflect a view that institutional strengthening is probably the most important challenge to conjunctive use management, especially in already developed irrigation systems where a more optimised management approach needs to be retro-fitted.

Optimum conjunctive management and what is meant by conjunctive use planning

Important factors to be considered in the planning process to optimise the use of groundwater and surface water are the fundamental differences between the two water sources in terms of:

- Availability;
- Cost, both capital and operating;
- Energy requirements (and hence CO₂ impacts).

These three factors need to be considered individually and collectively to develop a well planned conjunctive use irrigation system. Of these, the different availability (as a volume) and timing between groundwater and surface water is already recognised and positively utilised in optimisation planning.

Cost differences, usually as seen by farmers, between groundwater and surface water are a key factor to be considered, with subsidies common for electricity supplies (see, for example, Shah et al., 2006) impacting upon farmers behaviours (i.e. choices between surface and groundwater) and hence leading to outcomes not consistent with water planning objectives. In addition the net environmental outcomes resulting from a management strategy are not yet considered in most planning frameworks, such as the CO_2 impact of different options. Many authors (for example Piludo-Velazquez et al., 2006) have produced economic optimisation approaches. These tend to rely on assuming that the players in the market behave according to economic theory and also that there is a water trading regime in place that allows or encourages the redistribution of total water resources to the greatest economic good. In practice surface water to groundwater (and vice versa) trading regimes rarely operate across irrigation command areas worldwide. However such a trading approach should be encouraged as part of effective conjunctive management, noting that there are likely to be significant challenges in establishing rules that taking into account the different nature of the resources. All the above factors must ultimately aim to produce the maximum crop yield /m³ of water used.

Part 3: Prospects

6. Prospects for slowing or reversing trends through 'governance'

The broader topic to which this paper contributes is related to global groundwater governance. However, within the context of conjunctive use management, it is important to consider water governance, that is, governance for both surface water and groundwater. Good governance principles associated with groundwater alone will still apply, but they must be made to fit a broader governance paradigm – so-called Integrated Water Resource Management.

General water governance principles cover a number of main areas – authority, accountability, transparency, stakeholder participation and institutional integration. Authority relates to the policy and statutory powers vested in the government or delegated to an agency to administer and regulate on behalf of the government. The associated "Authority" becomes the decision maker who must be held accountable for operationalising

policy and legislative instruments. Such an "Authority" must be accountable for its decisions with appropriate mechanisms in place supportive of natural justice by enabling appeals against decisions to be independently reviewed. Transparency is required to demystify the decision making process, and so support stakeholder confidence in the management process, and the grounds for any appeal. Participation is required to ensure that there is ownership of the process by all stakeholders; this goes a long way to achieving planned outcomes. Finally, integration (both institutionally and technically) is required to ensure that all aspects of water tenure are subject to a single basic water resource regime. Water is a single resource and should be managed accordingly.

Governance Approaches

It is clear that optimum water resource use will be significantly advanced through planned management of conjunctive use in irrigation commands worldwide. There are a number of areas where the governance model will be crucial to the adoption of this planned management approach. However, it is useful to note that there is no single governance model that can be applied universally; rather elements of approaches will need to be chosen depending on the specific circumstances for each case.

Effective governance arrangements to underpin a conjunctive management strategy are deemed to be the most significant challenge. Danton and Marr (2007) in a discussion of the governance arrangements associated with the Uttar Pradesh conjunctive use example, make the point that "multi-faceted governance arrangements are necessary for successful management of smallholder surface water irrigation systems. In managing conjunctive use these arrangements become more complex...... The greater complexity in management arises from the need for coordinated management of the two resources through greater participation and networking of stakeholders at each stage of water allocation, use and management." Further, Livingston (2005; as referenced in Danton and Marr, 2007) subdivide water governance models for water supply systems into three types: Bureaucracy, Community and Market. Governance approaches may favour one part of these three, but will ultimately include elements of all.

Garduno and Foster (2010) listed a number of challenges when considering the governance of conjunctive use management. They reported that "Serious impediments have to be overcome to realize such water resource management policies. They are primarily institutional in character, given that the structure of provincial government organizations often simply mirrors current water-use realities and tends to perpetuate the status quo, rather than offering a platform for the promotion of conjunctive management."

In summary, the governance model will need to address four areas of endeavour: Legislative, Organisational, Capacity and Socio-political. In many countries, the organisational aspect will require the most significant changes to be made.

Institutional strengthening

Institutions that manage water, at both the national and regional scale will need to be strengthened to remove impediments. This will require the adoption of frameworks that promote integrated water resource management where surface water and groundwater functions operate collectively towards a single overarching objective, and the function of water and agriculture ministries are also aligned for this purpose. Institutions will need to be clear on who operates and manages irrigation commands; arrangements that may be inclusive of either the public or private sphere, or a combination of both.

The resolution of *chain of command* issues across various levels of government will also need to be reviewed. That is, each level of government must understand its role in implementing national water resource policy and be effective in enacting that role. Counter-activities at any level must be confronted and remedies provided. Institutions will need to have a strong compliance culture to ensure that outcomes are achieved.

Policy and legislation

In many instances, there will be a need to understand and review the current approaches to allocating rights to water, and the form and attributes of those rights. In many situations, policies and regulations may be poorly formulated and hence not operating efficiently to achieve the intended outcomes. Effective water allocation planning is paramount. Such planning will need to be supported by strong national policy and to occur within a framework that ensures sustainable levels of take and use of the resource. This will require significant technical input, especially within the context of the need to assess the available consumptive pool.

Conjunctive use management will rely on water policies and regulations that are efficient at promoting movement of access between the two resources when required and appropriate. Legal and market powers and mechanisms must be aligned to achieve this goal.

Planning

By its very nature planned conjunctive use will require a strong management platform. There is a need to clearly define objectives, outcomes, activities and performance measurement and compliance arrangements. Such plans should be based around water allocation mechanisms and have regard to the technical understanding of the total consumptive water available.

Plan implementation will require definition of investment requirements and decisions about who will make those investments, and who ultimately pays. Ideally, planning should incorporate the triple bottom line notions of achieving environmental, economic and social objectives.

Conjunctive use management will also require consideration of land use policy changes so that groundwater protection outcomes can be achieved. This is not a normal set of policy decisions in most developing and developed countries and will not only require considerable input, but also political support.

Market and pricing approaches

Surface water and groundwater will always have differential cost structures that apply to users. In centralised government systems, these cost structures may be heavily subsidised as a result of related policy decisions (for instance, those for food and energy) and there may be unwanted outcomes as a result; usually these relate to poor water use efficiency outcomes. In general, groundwater users fully finance their associated infrastructure whereas surface water infrastructure has been either wholly or partly subsidised by the State. The different ownership models contribute to differential cost impacts for irrigators, leading to decisions that are inconsistent with optimised planning objectives. Conjunctive management will need to understand and remove these impediments. State-sponsored groundwater development is an area where investment may be required.

There will also be differences in economic approaches at the macro and micro scale, and any activity to enhance the *water market* needs to acknowledge the two different scales of benefits. This is also true where economic incentives are implemented.

On the ground implementation

Planned conjunctive use management will benefit strongly from, and possibly require, strong ownership by the irrigated farming sector. This can be achieved by building strong local water user groups through targeted education and enabling actions. In the past, communities have been focused upon single issues (either surface water or groundwater) and there has been a reluctance to engage in management issues associated with the other side of the resource picture that would require reorganisation to better reflect the distribution of users. Overcoming this issue is exacerbated by a number of factors including the absence of a revenue base for cost recovery and the politicisation of the user groups towards maintaining subsidised surface water supplies.

There will need to be a participatory culture of education, demonstration and capacity building between governments and the irrigation farming community and its key stakeholders.

Knowledge generation

To facilitate conjunctive use management, knowledge will be required in two key areas – technical understanding of the spatial and temporal distribution of the total consumptive available water and support for planning through the capability to provide future impact scenarios. The latter will generally be in the form of a complex numerical model of aquifer-river basin performance. Conjunctive use management also requires the establishment or improvement of monitoring programmes so that the quantity and quality impacts of the use of surface water on groundwater and vice versa can be demonstrated, and so that the beneficial impacts of water management actions can be seen by all stakeholders.

Use of Financial and Market Based Instruments to promote Planned Conjunctive Use

Financial and market based instruments (FMBI) are a range of financial and economic measures which can be used to encourage specific actions and trends. In the context of water resource planning, FMBI can be direct financial incentives (e.g. taxation reduction, subsidies to lower electricity prices) or disincentives (e.g. taxation increases) or alternatively indirect tradeoffs or offsets (e.g. pollution reduction schemes) and the introduction of water trading.

Some countries have favoured a regulatory approach to bring about various water resource outcomes, while other countries have tended to favour economic instruments, in the belief that clear financial signals are a strong lever to active policy objectives. In the case of conjunctive use, the authors are of the view that in many countries subsidies which distort the true cost of water delivery (surface water and groundwater) bias irrigator behaviours and hence retard the potential for planned conjunctive use to contribute to optimal water use outcomes.

Conversely other FMBI (i.e. those not aligned with subsidies) can be a very powerful tool to encourage the adoption of optimal conjunctive use. The range of options tends to be very location and culture specific. Nonetheless schemes that provide both financial incentives (e.g. through taxation decreases) when a defined minimum volume of water is used conjunctively and indirect economic offsets (e.g. for salinity control) are considered the most effective. These should generally be used to "kick start" planned conjunctive use and should not be seen as permanent measures.

The introduction of clearly defined water "rights", the application of well defined caps (i.e. maximum limits of use of groundwater and surface water) and then the introduction of a water trading regime can operate to strongly facilitate more efficient total water use. Surface water trading regimes currently operate in many countries, however groundwater trading regimes are not so common. Surface water to groundwater (and vice versa) trading regimes are rare. Nonetheless water trading can represent a strong market instrument to encourage conjunctive use, if it is managed appropriately. There are however few examples in the world where this has occurred. This is especially an issue where the market mechanisms are not designed to account for environmental impacts (e.g. salinity effects).

FMBIs are not readily recognisable where governments exercise centralised control as opposed to a marketbased approach. However, in such centralised governance approaches, positive benefit-cost outcomes through similar initiatives as FMBIs can still be achieved in terms of measures of *national good*, that is, national gross production from irrigated agriculture, poverty alleviation, etc. The issue here is about applying the most appropriate reward and compliance signals to the water/irrigated agriculture sector. This discussion also indicates that water management policy and its role in planned conjunctive use is part of a larger policy position by governments that involves national food policy, poverty alleviation, economic growth, sustainability, climate change and energy considerations. Good governance will be more likely to be adopted once the impact on national water use policy of policy decisions (including subsidies) in these related areas is considered.

A suggested set of conjunctive use principles for consideration within a governance approach

The following is a suggested set of principles for the implementation of conjunctive use management within existing irrigation commands where existing infrastructure and historical governance arrangements are in place.

- Planning should be undertaken with full and detailed knowledge of the characteristics of both the surface water and groundwater systems, existing system operations and the demands of the cropping systems;
- Goals should be established that are intended to optimise the water supply/demand balance, irrespective of existing institutional, governance and regulatory models;
- Revised institutional arrangements underpinning the new conjunctive management model must be supported with a strong policy and legislative base;
- The combined surface water/groundwater system and their use should be managed so as to optimise net economic, social and environmental benefits taking into account national energy, food security, population and poverty reduction, sustainability and climate change policies and programs;
- Stakeholder participation should be encouraged.

From an operational point of view, some key guidelines to implementing conjunctive management include:

- A technically robust understanding of stream-catchment-aquifer interactions;
- A water balance that is inclusive of connectivity between the surface and groundwater systems;
- Technical assessment techniques commensurate with the understanding of the hydrological system and with explicit recognition as to the limitations to the validity and applicability of information;
- A strategic monitoring program for the catchment including the alignment of groundwater and surface water monitoring. Monitoring regimes should recognise the differences between assessment monitoring and management monitoring. Management monitoring refers to the monitoring of management rules and processes whilst assessment monitoring refers to monitoring of the technical or scientific aspects of stream-aquifer interactions (Fullagar, 2004).

In summary, conjunctive use planning is the structured water planning process whereby the different characteristics (technical, economic, social and institutional) of groundwater and surface water are compared and weighed against each other so that the optimum use of the two water sources is achieved. The fact that this rarely occurs throughout the world is testament to the entrenched water institutional structures and the very poor understanding of fundamental technical processes.

7. Conclusions

- There are a range of settings within which conjunctive use management can occur and there do not appear to be any situations where conjunctive use management should not be practiced;
- Planned conjunctive use management is far better than spontaneous conjunctive use;

- Most development has already occurred and no new "Greenfield" irrigation developments are likely at a significant scale. Most implementation of conjunctive use management will be by retro-fitting management arrangements to already existing systems;
- There are major economic and social reasons to encourage planned conjunctive use. The world cannot afford to continue to ignore this opportunity;
- Poverty reduction in irrigation areas is closely linked to water supply efficiency and hence to conjunctive use management;
- Institutional, economic, social and technical challenges will need to be addressed, probably in that order at the sovereign scale;
- The regulatory settings for water management for different sovereign States will be the most important setting for management approaches. Any institutional strengthening will need to be supported by strong policy and possible legislative changes;
- Conjunctive use management will be linked to sovereign policies related to energy, climate change adaption and to food security and hence a broader governmental approach will need to occur;
- An important part of planned conjunctive use is the identification of the true total cost of water resources and the separate cost to individual users (for example, electricity subsidies are very common). The total real cost and individual water user cost can be very different.
- The degree of connectivity of surface water and groundwater is an important technical consideration, but not one that will greatly influence whether conjunctive use management is successful;
- Institutional strengthening around groundwater management and a fully integrated water agency will be a major challenge in most areas;
- A minimum standard for conjunctive use management must be that there is some form of institutional arrangement related to groundwater management and that this must address issues such as sustainability via some form of regulation;
- Public education and supporting technical assessments will be an important part of conjunctive use management;
- Approaches that generate the greatest degree of flexibility in water management are to be encouraged.

8. References

Bredehoeft J D, 2011. Hydrologic Trade-Offs in Conjunctive Use Management. Groundwater Vol 49, No 4, pp 468-475.

Bredehoeft J D and Young R A, 1983. Conjunctive use of ground water and surface water for irrigated agriculture: risk aversion. Water Resources Research 19, no. 5: 1111–1121

Danton D and Marr AJ, 2007. Conjunctive use of surface water and groundwater in a water abundant river basin. Riversymposium, Australia, 2007

Evans R, 2007. The Impact of Groundwater Use on Australia's Rivers. Land and Water Australia, Technical report.

FAO, 1995. Land and water integration and river basin management. Proceedings of an FAO informal workshop, Rome, Italy, 31 January - 2 February 1993. Food and Agriculture Organization of the United Nations.

Foster S, Perry C, Hirata R and Garduño H, 2009. Groundwater resource accounting critical for effective management in a 'changing world'. GW-MATE Briefing Note Series, Note 16, World Bank, Washington DC. <u>www.woldbank.org/gwmate</u>

Foster S and Steenbergen F van, 2011. Conjunctive groundwater use: a 'lost opportunity' for water management in the developing world? *Hydrogeology Journal* DOI 10.1007/s10040-011-0734-1.

Foster S, Steenbergen F van, Zuleta J and Garduño H, 2010. Conjunctive use of groundwater and surface water: from spontaneous coping strategy to adaptive resource management. GW-MATE Strategic Overview Series 2, World Bank, Washington DC. <u>www.woldbank.org/gwmate</u>

Foster S, Tuinhof A, Kemper K, Garduño H and Nanni M, 2003. Groundwater Management Strategies facets of the integrated approach. GW-MATE Briefing Note Series, Note 3, World Bank, Washington DC. <u>www.woldbank.org/gwmate</u>

Foster S and Garduño H, 2006. Integrated approaches to groundwater resource conservation in the Mendozan Aquifers of Argentina. GW-MATE Case Profile Collection, Number 6, World Bank, Washington DC. www.woldbank.org/gwmate

Fullagar I, 2004. Rivers & Aquifers: Towards conjunctive water management (workshop proceedings). Bureau of Rural Sciences, Canberra.

Garduño H, Romani S, Sengupta B, Tuinhof A and Davis R, 2011. India Groundwater Governanc: Case Study. Water Papers, Water Partnership Program, World Bank

Garduño H and Foster S, 2010. Sustainable Groundwater Irrigation: approaches to reconciling demand with resources. GW-MATE Strategic Overview Series, Number 4, World Bank, Washington DC. <u>www.woldbank.org/gwmate</u>

Hafi Ahmed, 2002. Conjunctive use of groundwater and surface water in the Burdekin delta area. Australian Conference of Economists, Adelaide Sept-Oct 2002

IWMI, 2002. Innovations in groundwater recharge. IWMI-Tata water Policy Briefing, No. 1. <u>http://www.iwmi.cgiar.org/gwmate</u>

IWMI, 2005. Reducing poverty through integrated management of groundwater and surface water. Water Policy Briefing. Issue 13. International Water Management Institute, February 2005.

 IWMI,
 2006.
 http://www.iwmi.cgiar.org/publications/Water Policy Briefs/PDF/WPB20.pdf
 or

 http://www.iwmi.cgiar.org/assessment/Water%20for%20Food%20Water%20for%20Life/Chapters/Chapter%2
 or

 010%20Groundwater.pdf
 010%20Groundwater.pdf

McMahon G A, Arunakumaren N J and Bajracharya K, 2002. Estimation of the groundwater budget of the Burdekin River Delta aquifer, North Queensland, Australia. Proceedings of the IAH, Australian Chapter, Conference, Darwin

Meganck R A and Saunier R E, 2007. *Dictionary and Introduction to Global Environmental Governance*. Earthscan

Murray-Rust H and Vander Velde E, 1994. Conjunctive use of canal and groundwater in Punjab, Pakistan: management and policy options. Irrigation and Drainage Systems 8:201-231, 1994.

Nanni M, Foster S, Dumars C, Garduno H, Kemper K, Tuinhof A, 2004. Groundwater Legislation & Regulatory Provision from customary rules to integrated catchment planning. GW-MATE Briefing Note Series, Note 4, World Bank, Washington DC. <u>www.woldbank.org/gwmate</u>

Pulido-Velazquez M, Jenkins M W, and Lund J R, 2004. Economics values for conjunctive use and water banking in Southern California. Water Resources Research, 40/3

Pulido-Velazquez M P, Andreu J And Sahuquillo A, 2006. Economic Optimisation of Conjunctive Use of Surface Water and Groundwater at the Basin Scale. Jnl of Water Resources Planning and Management. ASCE 132:6.

Qureshi AS, Turral H, and Masih I, 2004. Strategies for the management of conjunctive use of surface water and groundwater resources in semi-arid areas: A case study from Pakistan. Research Report 86. International Water Management Institute

Sahuquillo A, 2004. Conjunctive Use of Surface Water and Groundwater. Encyclopaedia of Life Support Systems (http://www.eolss.net/Sample-Chapters/C07/E2-09-07-04.pdf)

Shah T, Dargouth S and Dinar A, 2006. Conjunctive use of groundwater and surface water. World Bank, Agricultural and Rural Development Notes. Issue 6 February 2006.

SKM 2011. National framework for integrated management of connected groundwater and surface water systems, Waterlines report, National Water Commission, Canberra.

Tsur, Y, 1990. The stabilisation role of groundwater when surface water supplies are uncertain: the implications for groundwater development. Water resources Research, Vol 26, No 5

Winter TC, Judson WH, Franke OL and Alley WM, 1998. Groundwater and surface water a single resource, Circular 1139, U.S. Geological Survey, Denver.

World Bank, 2006. Conjunctive Use of Groundwater and Surface Water. Agricultural and Rural Development Notes, Issue 6